



Kenton C. Ward, CFM Surveyor of Hamilton County Phone (317) 776-8495 Fax (317) 776-9628 Suite 188 One Hamilton County Square Noblesville, Indiana 46060-2230

October 4, 2019

To: Hamilton County Drainage Board

Re: Meridian Suburban Drain—Franciscan Orthopedic Center Relocation

Attached is a petition and plans for the proposed relocation of the Franciscan Orthopedic Center Drain. The relocation is being proposed by Meridian Development services LLC. The proposal is to reconstruct and relocate a small portion of the Meridian Suburban Regulated drain. The relocation is as shown per plans by Cripe Engineers, having job No. 7382 and dated June 19, 2019 on sheets C5 and C7-1.

125 feet of existing regulated drain is to be removed for this project. The relocation begins 67 feet west of existing Str. 10 at Sta. 2+19 of the Meridian Suburban Drain and is marked by new Str. 769 per the Cripe plan. The existing pipe to be removed runs westward along the North property line for 100 feet before stopping at existing Str. 11 and is 15" in diameter. The pipe then runs northward for 25 feet to existing Str. 11A and is 12" in diameter.

The relocation shall begin at new Str.769 on the existing Meridian Suburban Drain and then run 25 feet north with 15" RCP to new Str. 770 per the plans. Then, turning west, a total of 100 feet with 15" RCP connects to existing Str. 11A (existing structure 771 per cripe plan.)

The cost of the relocation is to be paid by Meridian Development Services LLC. Because the project is to be paid by the petitioner and is within the boundaries of the petitioner's property, the project falls under the requirements as set out in IC 36-9-27-52.5. Therefore, a noticed hearing is not required for the petitioner.

The petitioner has provided the Performance Bond as follows:

Bonding Company:

Zurich American Insurance Company

Bond Number:

9325442

Bond Date:

October 15th, 2019

Bond Amount:

\$26,706

I recommend that upon approval of the above proposed drain that the Board also approve the attached non-enforcement request. The nonenforcement is for the altering of the regulated drain easement widths as shown in the above referenced plans by Cripe Engineers on sheet C5.5.

I recommend approval of the relocation by the board at this time.

Kenton C. Ward, CFM Hamilton County Surveyor

KCW/pll

Revised June 1997

HAMILTON COUNTY DRAINAGE BOARD NOBLESVILLE, INDIANA

				D
A	UG	13	2019	

IN RE:	Meridian Suburban Regulated Drain		
	amilton County, Indiana)	

OFFICE OF HAMILTON COUNTY SURVEYOR

PETITION FOR RELOCATION AND RECONSTRUCTION

	Meridian Development Services, LLC (hereinafter Petitioner"),		
hereby	petitions the Hamilton County Drainage Board for authority to relocate and improve a		
section	of the Meridian Suburban Regulated Drain Drain, and in support of		
	tition advises the Board that:		
1.	Petitioner owns real estate through which a portion of the Meridian Suburban Regulated		
	Drain runs.		
2.	Petitioner plans to develop its real estate with roads, buildings, utilities, storm drains,		
	sanitary sewers and other structures.		
3.	Petitioner's proposed development of its real estate will require relocation and		
reconstruction of a portion of the Meridian Suburban Regulated Drain, as			
	specifically shown on engineering plans and specifications filed with the Hamilton		
	County Surveyor.		
4.	The work necessary for the proposed relocation and reconstruction will be undertaken at		
	the sole expense of the Petitioner and such work will result in substantial improvement to		
	theMeridian Suburban Regulated Drain, without cost to other property owners		
	on the watershed of the Meridian Suburban Regulated Drain.		
5.	Proposed relocation and reconstruction will not adversely affect other land owners within		
٠.	the drainage shed.		
6	Petitioner requests approval of the proposed relocation and reconstruction under		
0.	IC 36-9-27-52.5.		
,	WHEREFORE, Petitioner requests that an Order issued from the Hamilton County		
	age Board authorizing relocation and reconstruction of theMeridian Suburban Regulated		
	in conformance with applicable law and plans and specifications on file with the Hamilton		
Count	y Surveyor.		
	Muni		
	Signed Martin Rosenberg		
	Printed		

Adobe PDF Fillable Form

STATE OF INDIANA)
COUNTY OF HAMILTON)

BEFORE THE HAMILTON COUNTY DRAINAGE BOARD NOBLESVILLE, INDIANA

IN THE MATTER OF THE RECONSTRUCTION OF THE

Williams Creek Drainage Area, Meridian Suburban Arm, Franciscan Orthopedic Center Relocation

FINDINGS AND ORDER FOR RECONSTRUCTION

The matter of the proposed Reconstruction of the Williams Creek Drainage Area, Meridian Suburban Arm, Franciscan Orthopedic Center Relocation came before the Hamilton County Drainage Board for hearing on May 28, 2019, on the Reconstruction Report consisting of the report and the Schedule of Damages and Assessments. The Board also received and considered the written objection of an owner of certain lands affected by the proposed Reconstruction, said owner being:

Evidence was heard on the Reconstruction Report and on the aforementioned objections.

The Board, having considered the evidence and objections, and, upon motion duly made, seconded and unanimously carried, did find and determine that the costs, damages and expenses of the proposed Reconstruction will be less than the benefits accruing to the owners of all land benefited by the Reconstruction.

The Board having considered the evidence and objections, upon motion duly made, seconded and unanimously carried, did adopt the Schedule of Assessments as proposed, subject to amendment after inspection of the subject drain as it relates to the lands of any owners which may have been erroneously included or omitted from the Schedule of Assessments.

The Board further finds that it has jurisdiction of these proceedings and that all required notices have been duly given or published as required by law.

Wherefore, it is ORDERED, that the proposed Reconstruction of the Williams Creek Drainage Area, Meridian Suburban Arm, Franciscan Orthopedic Center Relocation be and is hereby declared established.

Thereafter, the Board made inspection for the purpose of determining whether or not the lands of any owners had been erroneously included or excluded from the Schedule of Assessments. The Board finds on the basis of the reports and findings at this hearing as follows:

COUNTY PRAINAGE BOARD

PRESIDENT

Be

ATTEST:

, and ductive beenedary

FRANCISCAN ORTHOPEDIC CENTER OF EXCELLENCE Engineer's Cost Estimate for Reconstrution of the Regulated Drain Prepared for Hamilton County Surveyor's Office

	DESCRIPTION	QUANTITY	UNIT	U	NIT COST	COST EST.
1	15" RCP	125	LF	\$	72.00	\$9,000
2	Manhole Structures	3	EA	\$	2,800.00	\$8,400
3	Excavation and Backfill of Pipe & Structures	175	LF	\$	24.00	\$4,200
4	Seeding with Mulch	220	SY	\$	1.75	\$385
5	Erosion Control Blanket and Seeding	90	SY	\$	3.00	\$270
6						
NICIA	NEER'S COST ESTIMATE TOTAL					\$22,255

Note: Estimate provided with assistance from Tonn & Blank

Bond Amount: 120% of Engineer's Estimate

\$ 26,706.00

Engineer's Signature_

Jennifer M Lasch, PE, LEED BD+C
Cripe

STATE OF

MDIANA CONAL ENGINEER

SOONAL ENGINEER

STATE OF

STATE O





Zurich American Insurance Company Fidelity and Deposit Company of Maryland 1299 Zurich Way Schaumburg, IL 60196-1056

Phone 800-876-2616 317-816-4899

OCT 22 2019

SUBDIVISION PERFORMANCE BOND

OFFICE OF HAMILTON COUNTY SURVEYOR

HCDB-2019-00045 Bond No. 9325442

KNOW ALL MEN BY THESE PRESENTS, THAT WE Tonn and Blank Construction, LLC, located at 1623 Greenwood Avenue, Michigan City, IN 46360 as Principal, and Fidelity and Deposit Company of Maryland, 1299 Zurich Way, Schaumburg, IL 60196-1056 an Illinois Corporation, as Surety are held and firmly bound unto: Hamilton County Surveyor's Office, One Hamilton County Square, Suite 118, Noblesville, IN 46060-2230, as Obligee in the penal sum of Twenty Six Thousand, Seven Hundred Six and 00/100 Dollars (\$26,706.00), lawful money of the United States of America for the payment of which well and truly to be made, we bind ourselves, our heirs, executors, administrators, successors and assigns, jointly and severally, firmly by these presents.

WHEREAS, Tonn and Blank Construction, LLC has agreed to construct at Franciscan Orthopedic Center of Excellence the following improvements:

Reconstruction of a portion of the Meridian Suburban Drain

NOW, THEREFORE, THE CONDITION OF THIS OBLIGATION IS SUCH, that if the said Principal shall construct, or have constructed the improvements herein described, and shall save the Obligee harmless from any loss, cost or damage by reason of its failure to complete said work, then this obligation shall be null and void, otherwise to remain in full force and effect, and the Surety, upon receipt of a resolution of the Obligee indicating that the improvements have not been installed or completed, will complete the improvements or pay to the Obligee such amount up to the Principal amount of this bond which will allow the Obligee to complete the improvements.

Upon approval by the Obligee, this instrument may be proportionately reduced as the public improvements are completed.

and dated this 15th

Form and Blank Construction, LLC

BY: Signed, sealed and dated this 15th day of October, 2019.

Steven Eckiss, Chief Financial Officer

Fidelity and Deposit Company of Maryland

Robin L. Young, Attorney In-Fact

ZURICH AMERICAN INSURANCE COMPANY COLONIAL AMERICAN CASUALTY AND SURETY COMPANY FIDELITY AND DEPOSIT COMPANY OF MARYLAND POWER OF ATTORNEY

KNOW ALL MEN BY THESE PRESENTS: That the ZURICH AMERICAN INSURANCE COMPANY, a corporation of the State of New York, the COLONIAL AMERICAN CASUALTY AND SURETY COMPANY, a corporation of the State of Illinois, and the FIDELITY AND DEPOSIT COMPANY OF MARYLAND a corporation of the State of Illinois (herein collectively called the "Companies"), by Robert D. Murray, Vice President, in pursuance of authority granted by Article V, Section 8, of the By-Laws of said Companies, which are set forth on the reverse side hereof and are hereby certified to be in full force and effect on the date hereof, do hereby nominate, constitute, and appoint Daniel C. APPEL, Kathleen T. DEVITO, Brenda RAYMER, Lora L. YOUNG, Lakisa L. MASON, Keith CORDER, Robin L. YOUNG and Androw APPEL, all of Indianapolis, Indiana, its true and lawful agent and Attorney-in-Fact, to make, execute, seal and deliver, for, and on its behalf as surety, and as its act and deed: any and all bonds and undertakings, and the execution of such bonds or undertakings in pursuance of these presents, shall be as binding upon said Companies, as fully and amply, to all intents and purposes, as if they had been duly executed and acknowledged by the regularly elected officers of the ZURICH AMERICAN INSURANCE COMPANY at its office in New York, New York., the regularly elected officers of the COLONIAL AMERICAN CASUALTY AND SURETY COMPANY at its office in Owings Mills, Maryland., and the regularly elected officers of the FIDELITY AND DEPOSIT COMPANY OF MARYLAND at its office in Owings Mills, Maryland., in their own proper persons

The said Vice President does hereby certify that the extract set forth on the reverse side hereof is a true copy of Article V, Section 8, of the By-Laws of said Companies, and is now in force.

IN WITNESS WHEREOF, the said Vice-President has hereunto subscribed his/her names and affixed the Corporate Seals of the said ZURICH AMERICAN INSURANCE COMPANY, COLONIAL AMERICAN CASUALTY AND SURETY COMPANY, and FIDELITY AND DEPOSIT COMPANY OF MARYLAND, this 30th day of September, A.D. 2019.







ATTEST:
ZURICH AMERICAN INSURANCE COMPANY
COLONIAL AMERICAN CASUALTY AND SURETY COMPANY
FIDELITY AND DEPOSIT COMPANY OF MARYLAND

By: Robert D. Murray
Vice President

Dawn & Brown

By: Dawn E. Brown Secretary

State of Maryland County of Baltimore

On this 30th day of September, A.D. 2019, before the subscriber, a Notary Public of the State of Maryland, duly commissioned and qualified, Robert D. Murray, Vice President and Dawn E. Brown, Secretary of the Companies, to me personally known to be the individuals and officers described in and who executed the preceding instrument, and acknowledged the execution of same, and being by me duly sworn, deposeth and saith, that he/she is the said officer of the Company aforesaid, and that the seals affixed to the preceding instrument are the Corporate Seals of said Companies, and that the said Corporate Seals and the signature as such officer were duly affixed and subscribed to the said instrument by the authority and direction of the said Corporations.

IN TESTIMONY WHEREOF, I have hereunto set my hand and affixed my Official Seal the day and year first above written.

ones of

Constance a. Dunn

Constance A. Dunn, Notary Public My Commission Expires: July 9, 2023



Surveyor of Hamilton County Phone (317) 776-8495 Fax (317) 776-9628

One Hamilton County Square Noblesville, Indiana 46060-2230

To: Hamilton County Drainage Board

October 13, 2022

Re: Meridian Suburban Drain: Franciscan Orthopedic Center Relocation

Attached are as-built, certificate of completion & compliance, and other information for Franciscan Orthopedic Center Relocation. An inspection of the drainage facilities for this section has been made and the facilities were found to be complete and acceptable.

During construction, changes were made to the drain, which will alter the plans submitted with my report for this drain-dated October 4, 2019. The report was approved by the Board at the hearing held October 28, 2019. (See Drainage Board Minutes Book 19, Pages 40-41) The changes are as follows: the 15" RCP between existing structure 11A & structure 770 was changed to 15" HDPE. The 15" pipe was shortened over all by 1 foot. The length of the drain due to the changes described above is now 124 feet.

The non-enforcement was approved by the Board at its meeting on October 28,2019 and recorded under instrument #2019054056.

The following sureties were guaranteed by Zurich American Insurance Company and released by the Board on its October 24, 2019, meeting.

Bond-LC No: 9325442 Amount: \$26,706.00 For: Storm Sewers & SSD

Issue Date: October 15, 2019

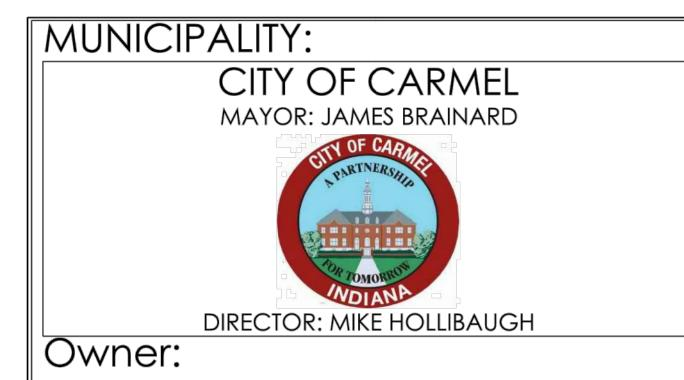
I recommend the Board approve the drain's construction as complete and acceptable.

Kenton C. Ward, CFM

Hamilton County Surveyor

CERTIFICATE OF COMPLETION AND COMPLIANCE

To: Hamilton County Surveyor Meridian Suburban Drain - Franciscan Orthopedic Center Relocation Re: I hereby certify that: 1. I am a Registered Land Surveyor or Engineer in the State of Indiana. 2. I am familiar with the plans and specifications for the above referenced subdivision. 3. Thave personally observed and supervised the completion of the drainage facilities for the above referenced subdivision. 4. The drainage facilities within the above referenced subdivision to the best of my knowledge, information and belief have been installed and completed in conformity with all plans and specifications. 5. The drainage facilities within the above referenced subdivision to the best of my knowledge, information and belief have been correctly represented on the Record Drawings, Digital Record Drawings and the Structure Data Spreadsheet. ____ Date: _9/26/2022 Type or Print Name: Jeffrey A. Douglass Business Address: 9025 River Road Indianapolis, IN 46240 Telephone Number: 317-547-5580 INDIANA REGISTRATION NUMBER **SEAL** LS29700000 29700000



Meridian Development Services, LLC 201 N.PENNSYLVANIA PKWY, SUITE 100 INDIANAPOLIS, INDIANA 46208

DESIGNER:

MSKTD & ASSOCIATES

930 NORTH MERIDIAN STREET INDIANAPOLIS, INDIANA 46204

ENGINEER:



3939 PRIORITY WAY SOUTH DRIVE, SUITE 200 INDIANAPOLIS, INDIANA 46240 MAIN (317) 844-6777 FAX (317) 706-6451 JLASCH@CRIPE.BIZ

LANDSCAPE:

CONTEXT DESIGN

12 SOUTH MAIN STREET, SUITE 200 FORTVILLE, IN 46040

MEP:

IMEG

8900 KEYSTONE CROSSING #210 INDIANAPOLIS, IN 46240

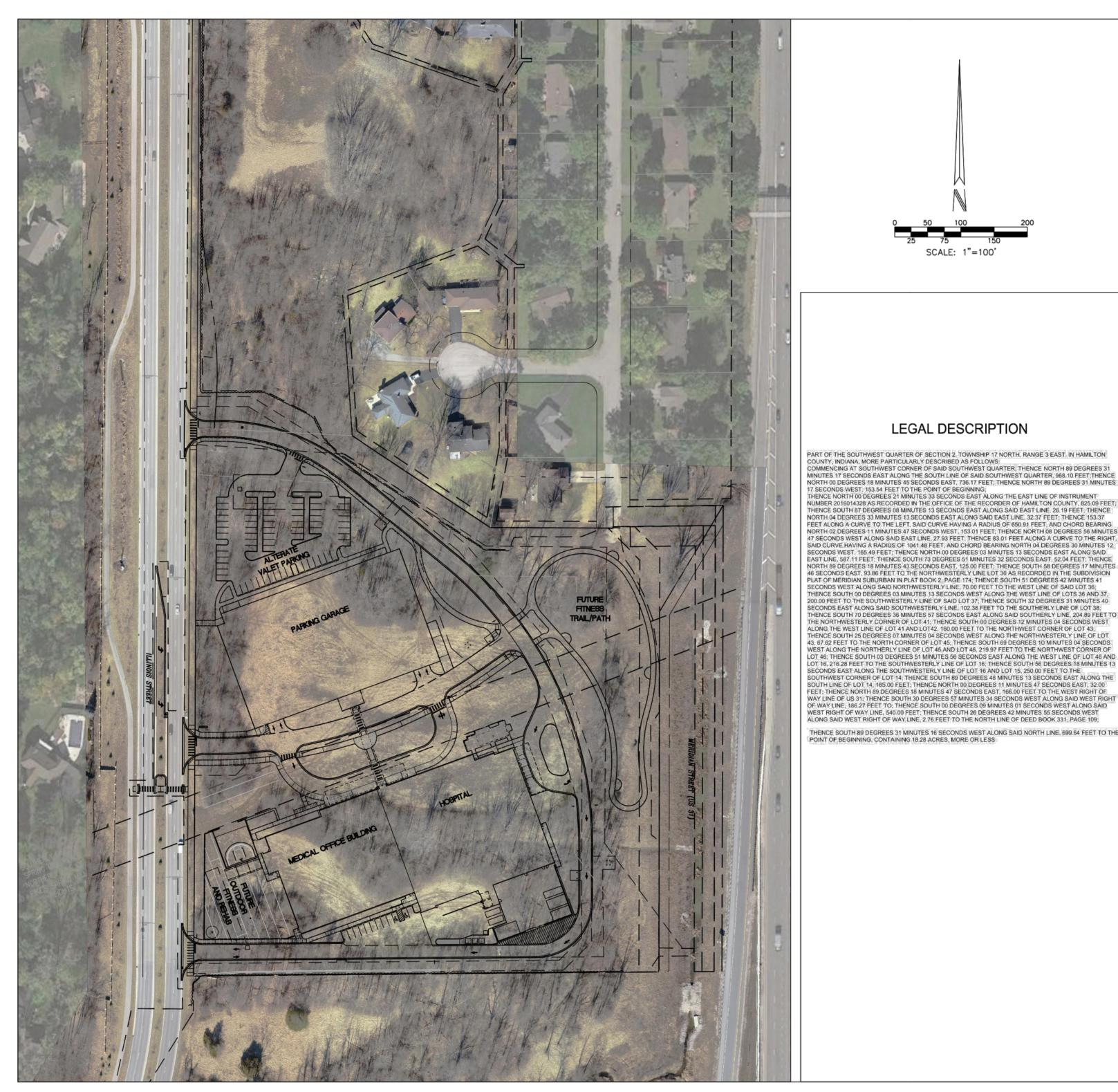
DEVELOPER:

TONN AND BLANK CONSTRUCTION, LLC.


5721 PROGRESS ROAD INDIANAPOLIS, IN 46241 O: (317) 423-1020 MARTIN.ROESLI@TONNANDBLANK.COM

LOCATION MAP: \Rightarrow = SITE VICINITY MAP: HAMILTON COUNTY

CONSTRUCTION PLANS FOR FRANCISCAN ORTHOPEDIC CENTER OF EXCELLENCE



- 1. NO EARTH DISTURBING ACTIVITY MAY COMMENCE WITHOUT AN APPROVED STORM WATER MANAGEMENT PERMIT.
- 2. A COMPLETE SET OF PLANS APPROVED AND SIGNED BY THE CITY OF CARMEL ENGINEER AND CARMEL UTILITIES SHALL BE MAINTAINED ON THE CONSTRUCTION SITE AT ALL TIMES.
- 3. ALL WORK IN THE DEDICATED RIGHT-OF-WAY WILL REQUIRE AN APPROVED PERMIT AND A LICENSE AND PERMIT BOND. 4. UTILITY RELOCATIONS REQUIRED BY THE PROJECT SHALL BE THE RESPONSIBILITY OF THE DEVELOPER. UTILITY LINE RELOCATIONS REQUIRED FOR ROAD PROJECTS THAT RESULT IN A CONFLICT WITH PROPOSED DEVELOPMENT SHALL BE THE DEVELOPER TO RESOLVE WITH THE UTILITY. EXISTING POLE LINES REQUIRED TO BE RELOCATED TO WITHIN ONE FOOT OF
- PROPOSED RIGHT-OF-WAY LINE. 5. ALL EXISTING PERIMETER ROAD DRAINAGE STRUCTURES AND BRIDGES ACROSS THE FRONTAGE OF THIS DEVELOPMENT ARE INDICATED ON THE PLANS. PROVISIONS HAVE BEEN MADE TO IMPROVE OR REPLACE ANY DRAINAGE STRUCTURES AND BRIDGES NECESSARY OR AS REQUEST BY THE CITY TO ACCOMMODATE THE PAVEMENT WIDENING, AUXILIARY LANES, MULTI-USE PATH, AND ANY OTHER REQUIRED IMPROVEMENTS TO THE PROPERTY OR THE ROADWAY. THE COST TO IMPROVE OR REPLACE ANY DRAINAGE STRUCTURES AND BRIDGES WILL BE BORNE BY THE DEVELOPER.
- 6. DAMAGE TO THE EXISTING RIGHT-OF-WAY SHALL BE RESTORED/REPAIRED TO THE SATISFACTION OF THE CITY AT THE COMPLETION OF THE PROJECT. THE CONTRACTOR IS ENCOURAGE TO INSPECT THE RIGHT-OF-WAY WITH THE CITY PRIOR TO THE START OF CONSTRUCTION TO DOCUMENT THE EXISTING CONDITION OF THE RIGHT OF WAY
- 7. ALL PAVING WITHIN THE EXISTING AND PROPOSED CITY RIGHT-OF-WAY SHALL CONFORM TO THE REQUIREMENTS OF THE DEPARTMENT OF ENGINEERING. THE CONTRACTOR SHALL CONTACT THE DEPARTMENT OF ENGINEERING TO SCHEDULE A PRE-CONSTRUCTION MEETING TO REVIEW THE DEPARTMENT'S CONSTRUCTION REQUIREMENTS, STAFF NOTIFICATION REQUIREMENTS, REQUIRED INSPECTIONS FOR CERTAIN STAGES OF THE WORK TO REVIEW THE AUTHORITY OF THE DEPARTMENT AS IT RELATES TO WORK WITHIN THE EXISTING AND PROPOSED RIGHT-OF-WAY.



LEGAL DESCRIPTION

PROJECT DATA:

TOTAL DISTURBED AREA 13.13 AC LOT COVERAGE PERCENTAGE:

PUD & U.S HIGHWAY 31 CORRIDOR OVERLAY ZONE TWENTY (20) FOOT MINIMUM FRONT YARD SETBACK

SHEETS INCLUDED IN AS-BUILT SUBMITTAL

SHEET INDEX: DESCRIPTION **COVER SHEET**

> OVERALL SITE PLAN SITE PLAN SITE DETAILS

MAP SHEET

CITY OF CARMEL RIGHT-OF-WAY POLICY CITY OF CARMEL CONCRETE CURB POLICY GRADING PLAN AND DRAINAGE PLAN

EXISTING CONDITIONS AND DEMOLITION PLAN

FLOOD ROUTING PLAN

STORMWATER POLLUTION PREVENTION PLAN STORMWATER POLLUTION PREVENTION PLAN STORMWATER POLLUTION PREVENTION DETAILS STORMWATER POLLUTION PREVENTION NOTES

OVERALL UTILITY PLAN UTILITY PLAN UTILITY DETAILS

> STORM SEWER PLAN AND PROFILES STORM SEWER DETAILS WATER PLAN AND PROFILES

MAINTENANCE OF TRAFFIC PLAN

WATER DETAILS TREE PROTECTION AND DEMOLITION PLAN MATERIALS & NOTES PLAN

MATERIALS & NOTES PLAN ALTERNATE PLANTING PLAN PLANTING PLAN ALTERNATE PARKING

PLANTING PLAN L500 - L501 | SITE DETAILS PLANTING DETAILS

AS-BUILT

BENCHMARKS:

REFERENCE BENCHMARK: HAM 64 - AN INDIANA DEPARTMENT OF NATURAL RESOURCES CONTROL STATION TABLET STAMPED "HAM 64 1989". AT 116TH STREET BRIDGE OVER WILLIAMS CREEK, SET ON THE SOUTHWEST CONCRETE WINGWALL OF THE BRIDGE. ELEV. = 834.28 (NAVD 1988 DATUM)

PROJECT T.B.M. #1: SOUTH CAP BOLT OF A FIRE HYDRANT LOCATED ON THE SOUTHEAST SIDE OF THE ROUNDABOUT AT 111TH STREET AND ILLINOIS STREET, APPROXIMATELY 180 FEET EAST OF ILLINOIS STREET AND 45 FEET SOUTH OF 111TH STREET. ELEV. = 844.40 (NAVD 1988 DATUM)

PROJECT T.B.M. #2: CUT BOX ON NORTHWEST CORNER OF A BOX CULVERT UNDER OF ILLINOIS STREET. ELEV. = 824.48 (NAVD 1988 DATUM)

AGENCY & UTILITY INFO:

AGENCY/UTILITY	PHONE NUMBER
WATER DEPT.	317-571-2443
IPL	317-261-5047
VECTREN	317-776-5532
AT&T	317-252-4275
BRIGHTHOUSE NET,	317-632-9077
CITY ENGINEER	317-571-2441
CITY UTILITIES	317-571-2443
CO. SURVEYOR	317-776-8495
D.O.C.S.	317-571-2417
STREET DEPT.	317-773-2001
SANITARY - TRICO	317-571-2634
CARMEL FIRE DEPARTMENT	317-571-2600
CAUTION	
LOCATIONS OF ALL EXISTING UNDERGROUND UTILITIES SHOWN OF	N THIS PLAN ARE BASED UPON

CRIPE TEAM:

	PROJECT MANAGER	JENNIFER LASCH, PE, LEED BD+C	317-706-6346		
	PROJECT ENGINEER	DAVID KUEHNEN, PE	317-706-6382		
	CIVIL DESIGN ASSOCIATE	JACLYN HENSEL, EI	317-706-6364		
	PROJECT SURVEYOR	PAUL KLODZEN, PS	317-706-6467		
	QUALITY ASSURANCE	DAVID LACH, PE, LEED BD+c	317-706-6361		

ABOVE GROUND EVIDENCE (INCLUDING, BUT NOT LIMITED TO, MANHOLES, INLETS, VALVES, AND MARKS MADE UPON THE GROUND BY OTHERS) AND ARE SPECULATIVE IN NATURE. THERE MAY ALSO

BE OTHER EXISTING UNDERGROUND UTILITIES FOR WHICH THERE IS NO ABOVE GROUND EVIDENCE OR FOR WHICH NO ABOVE GROUND EVIDENCE WAS OBSERVED. THE EXACT LOCATIONS OF SAID

EXISTING UNDERGROUND UTILITIES SHOULD BE VERIFIED BY THE CONTRACTOR PRIOR TO ANY AND



& Associates



for Ğ

08-19-19

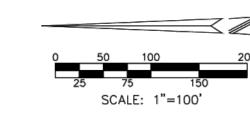
7382 ASI #12; BP #2; RFI#83T ASI #13, BP #2 5TH SUBMITTAL TO CARMEL ISSUED FOR CONSTRUCTION

SET DESCRIPTION **BP#2 SITE**

PROJECT NO.

SHEET TITLE **COVER SHEET**

SHEET NUMBER





SANITARY SEWER AS-BUILT STATEMENT

As—Built information for sanitary sewer rims are based upon above ground evidence of the existing sanitary sewer system. The strike through data shown on the Sanitary Sewers are the proposed elevations for all the structures to be placed. Said information has been replaced by the as—built information per elevations collected in the field on February 3, 2022.

★ 29700000

AS-BUILT



1715 Magnavox Way
Fort Wayne, IN 46804
260.432.9337

930 North Meridian
Indianapolis, IN 46204
317.917.1190







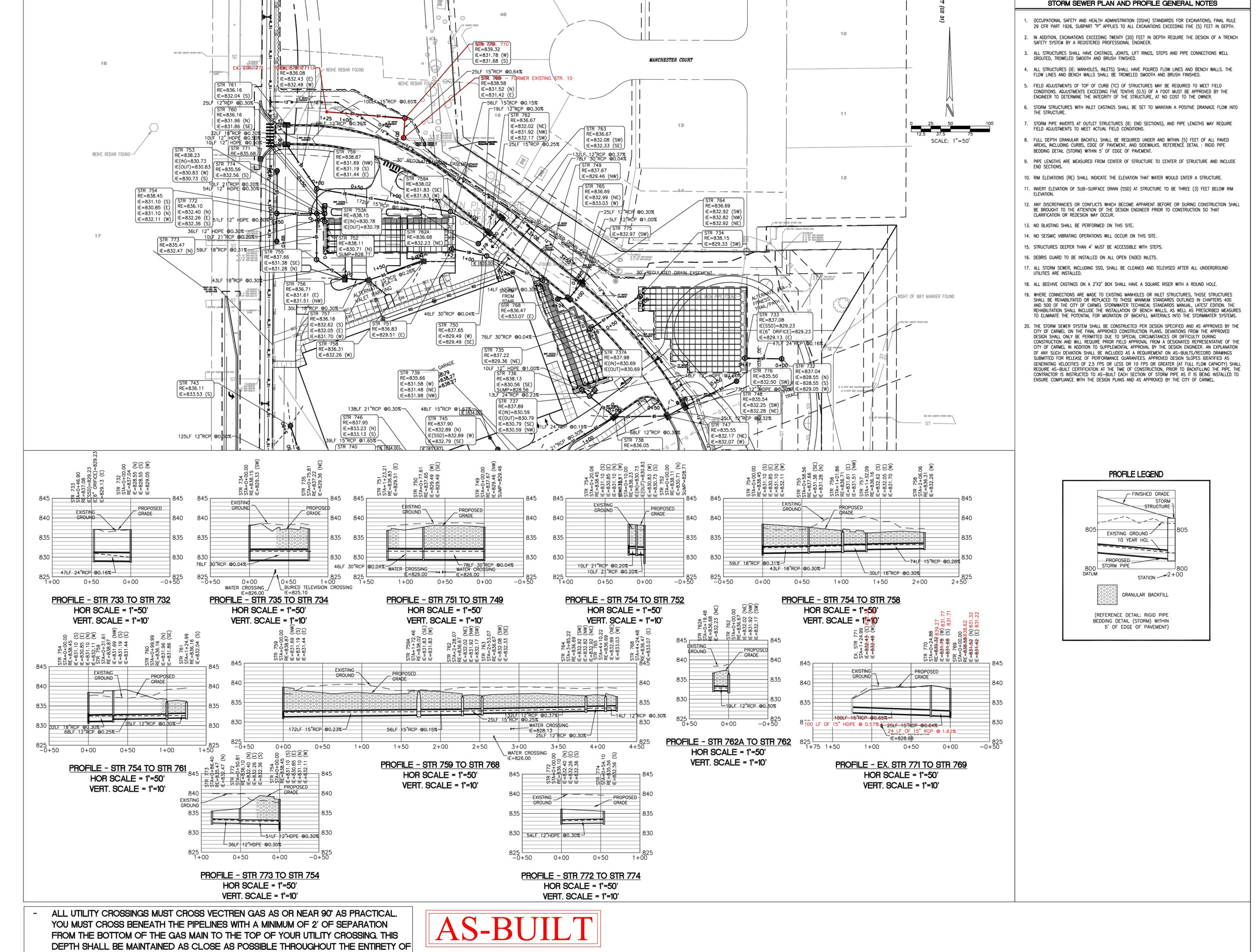
PROJECT NO. **7382**

08-19-19

SET DESCRIPTION BP#2 SITE

OVERALL UTILITY PLAN

SHEET NUMBER



EASEMENT. THE ELECTRICAL LINE MUST BE ENCASED IN CONDUIT THAT MEETS THE CODE REQUIREMENTS FOR THIS PROJECT.

- FINAL GRADES MUST BE A MINIMUM OF 48" OF COVER OVER THE GAS TRANSMISSION PIPELINES. THIS DEPTH SHOULD EXTEND THROUGHOUT THE ENTIRETY OF THE EASEMENT.
- THE VIBRATORY DRUM IS NOT TO BE USED WHEN USING A ROLL COMPACTOR OVER OUR PIPELINES. HAND HELD PNEUMATIC COMPACTORS ARE ACCEPTABLE WITHIN 2' OF THE GAS PIPELINES.
- PRIOR TO ANY EQUIPMENT CROSSING VECTREN'S GAS PIPELINE, YOU MUST SUBMIT YOUR EQUIPMENT FOR A WHEEL LOAD ANALYSIS.
- STRUCTURES ARE NOT PERMITTED WITHIN THE EASEMENT. THIS INCLUDES CATCH BASINS, MANHOLES, INLETS, LIGHT POLES, BUILDINGS, FIRE HYDRANTS, ETC.
- CONTRACT OPERATIONS AT 765-808-0468 AT LEAST 48 HOURS IN ADVANCE OF YOUR WORK TO COORDINATE A VECTREN FIELD TECH AT THE SITE.
- THE SKYWALK MUST MAINTAIN A MINIMUM OF 25' ABOVE FINAL GRADE.

This copy printed from Digital Archive of the Hamilton County Surveyor's Office; One Hamilton Co. Square, Ste., Noblesville, In 46060

STORM SEWER AS-BUILT STATEMENT

As-Built information for storm sewer rims are based upon above ground evidence of the existing storm sewer system. The strike through data shown on the Storm Sewers are the proposed elevations for all the structures to be placed. Said information has been replaced by the as-built information per elevations collected in the field on February 3, 2022.





Architecture | Engineering | Interior Design

1715 Magnavox Way 930 North Meridian Fort Wayne, IN 46804 Indianapolis, IN 46204 260.432.9337 317.917.1190





9

PROJECT NO.

SET DESCRIPTION **BP#2 SITE**

SHEET TITLE STORM SEWER PLAN

AND PROFILES

SHEET NUMBER